#### Hydrodynamic, Sediment and Water Quality Model Framework to Support Resource Management Planning for the Sacramento San Joaquin River Delta

5<sup>th</sup> National Conference on Ecosystem Restoration NCER 2013

S. Lu, P. Craig, C. Wallen, Z. Liu, A. Stoddard, W. McAnnally and E. Maak



US Army Corps of Engineers BUILDING STRONG<sub>®</sub>

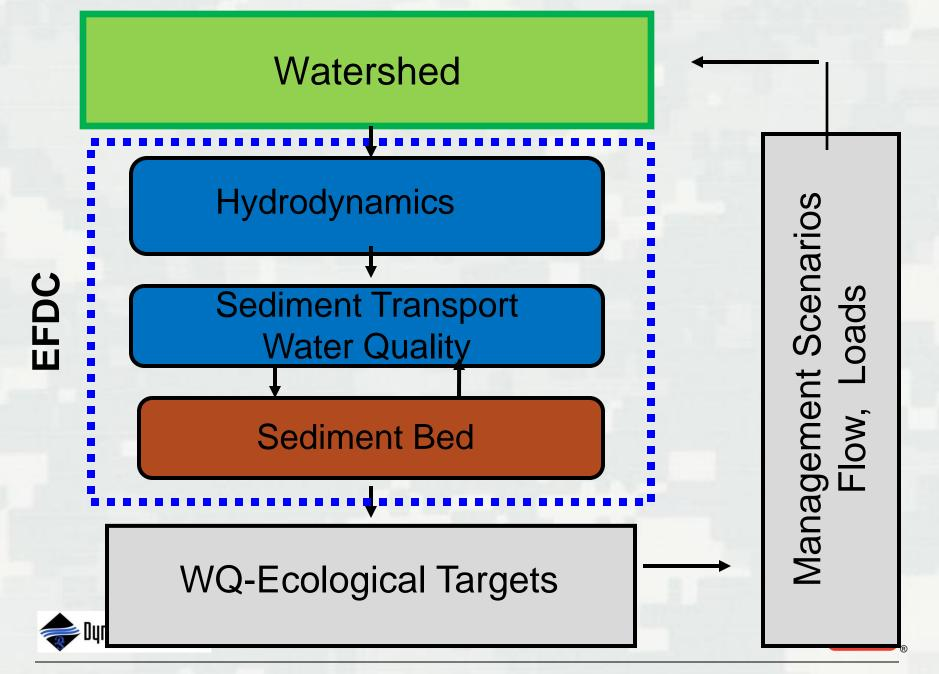


### **Goals for Resource Management**

- CALFED Act of 2007 directed USACE to address resource management issues in the Delta with California Department of Water Resources
- Surface water modeling framework developed to support planning efforts to meet co-equal goals for sustainable resource management
  - Ensure availability of abundant clean water supply for municipal and agricultural uses
  - Restoration and maintenance of ecological resources

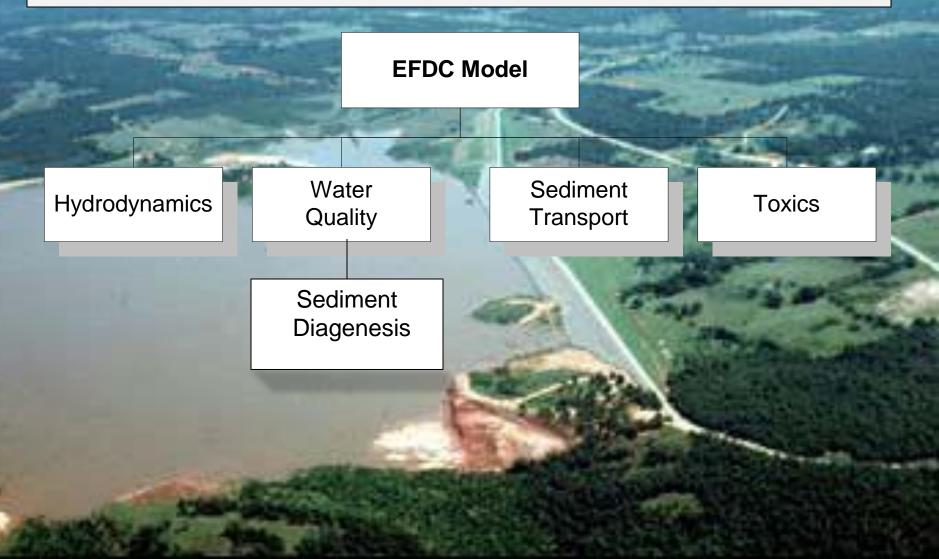






**BUILDING STRONG**®

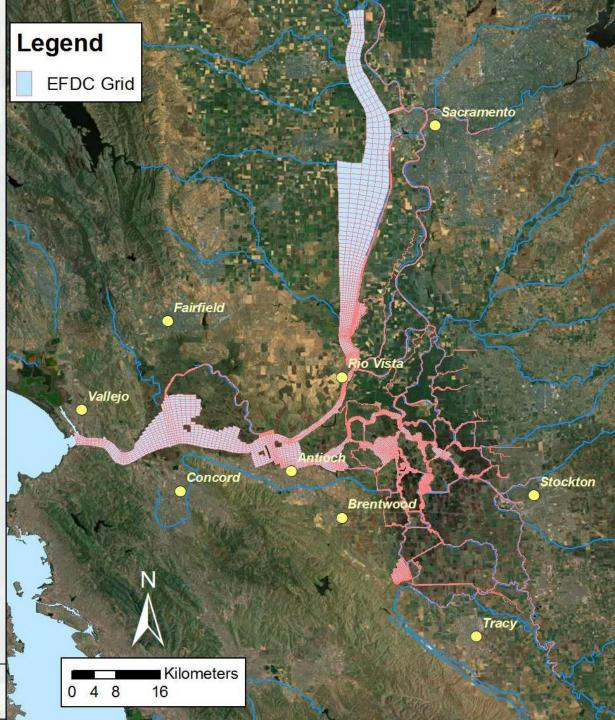
#### EFDC Overview Environmental Fluid Dynamics Code (EFDC)

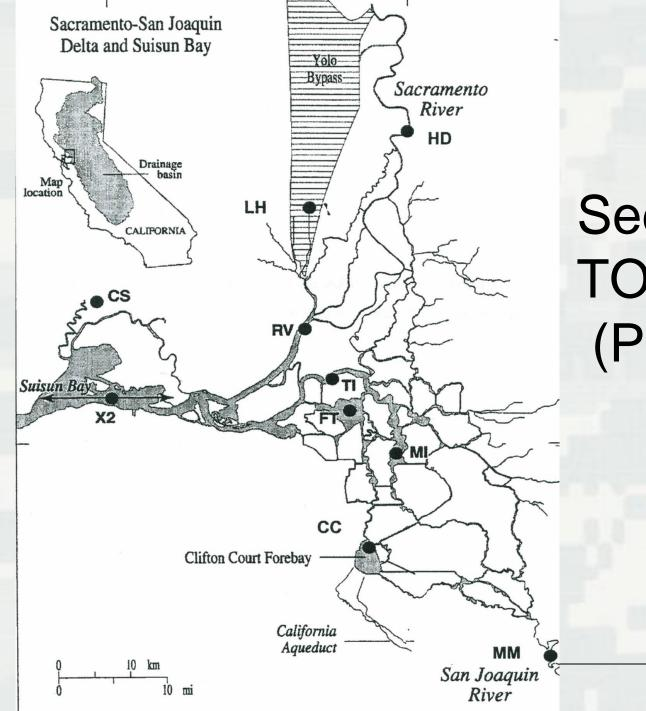


#### Delta Water Quality Model

- 16,510 horizontal cells
- Four vertical layers
- 2003-2004
- Tides: Carquinez Strait
- 6 Rivers (USGS)
- 5 Pump stations
- 4 Structures
- 15 Wastewater Plants







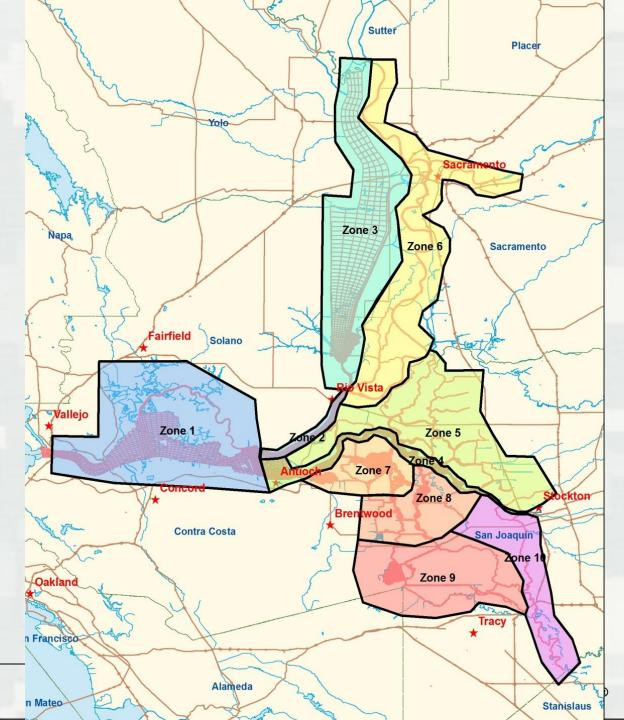
### Sediment Bed TOC & TON (Pilon, 2006)



#### **BUILDING STRONG**®

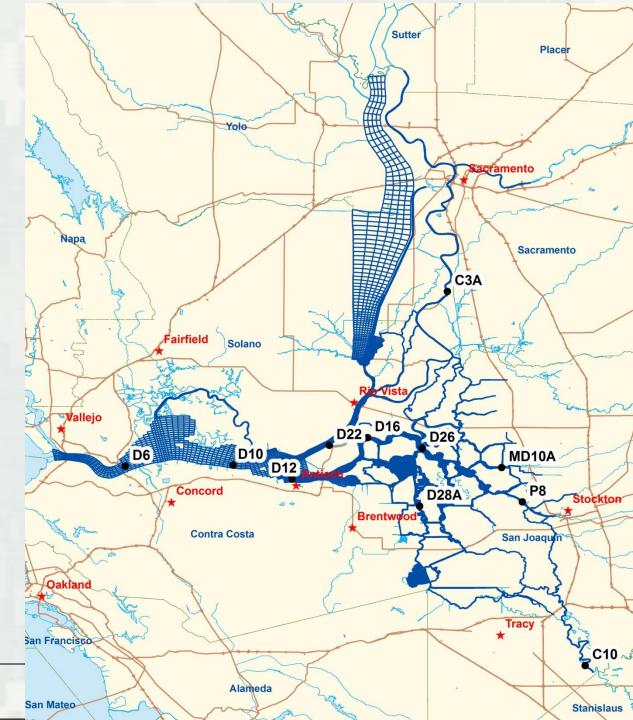
### 10 Sediment Diagenesis Zones

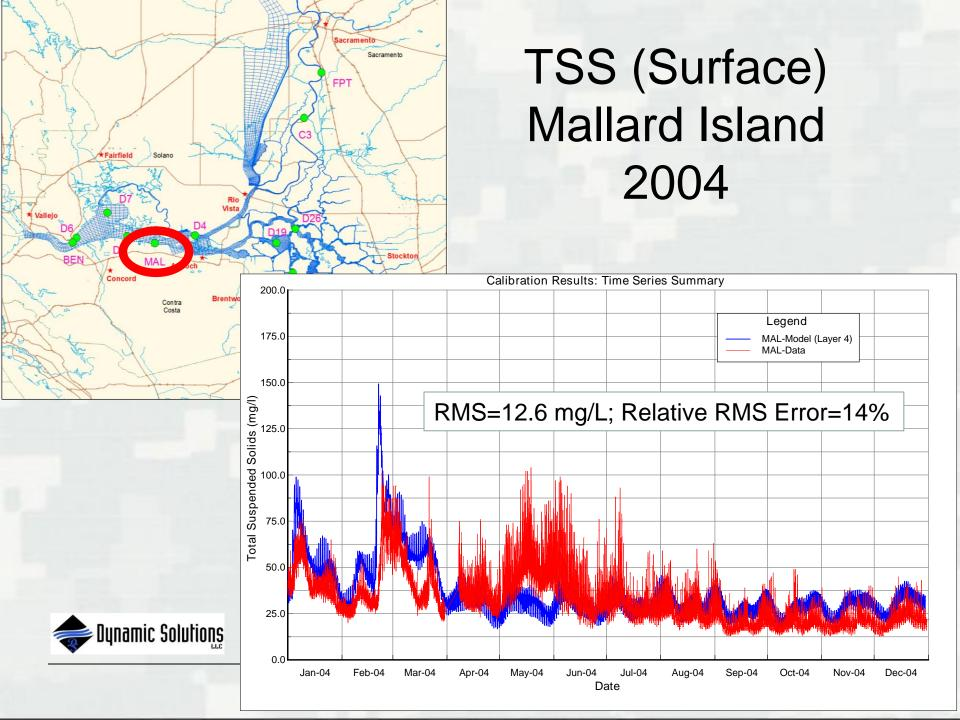




# Water Quality Calibration Validation **Stations** 2003-2004



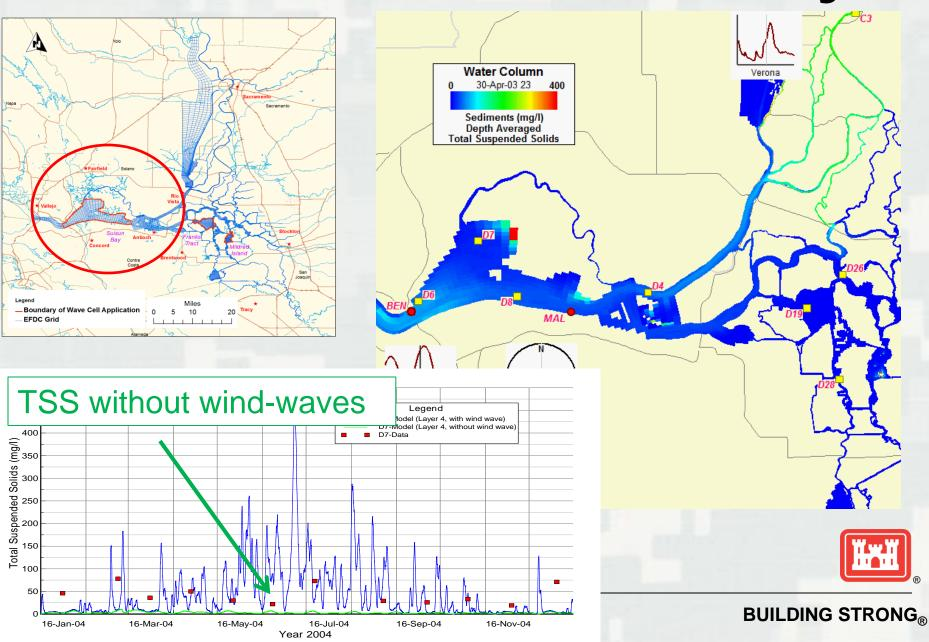


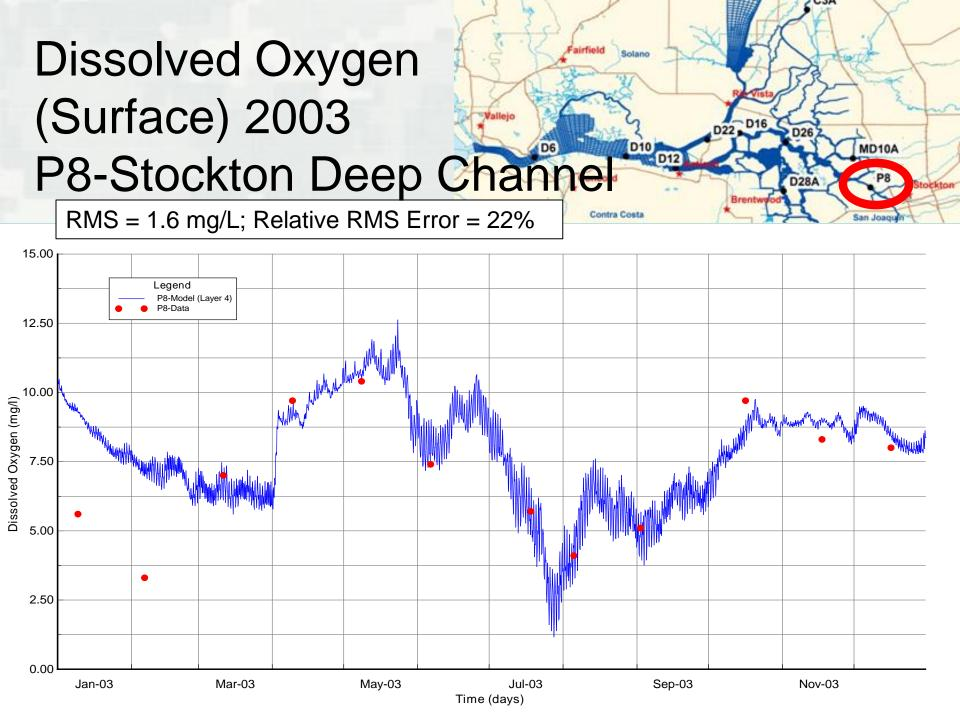


### Wind Waves & Sediment Transport

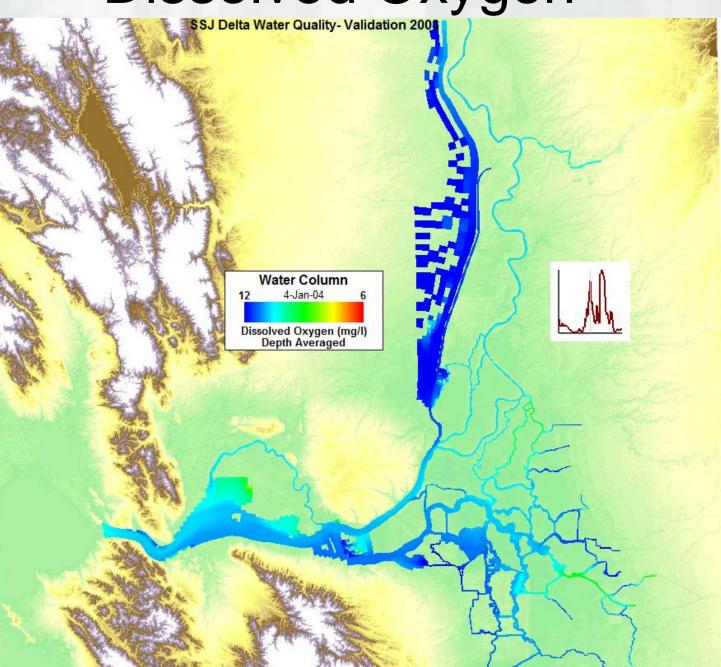
Improved simulation of sediment transport for shallow water and wind wave mixing Help design structures: breakwater, storm surge barriers, manage wetlands Help design physical or vegetative barriers to reduce sediment

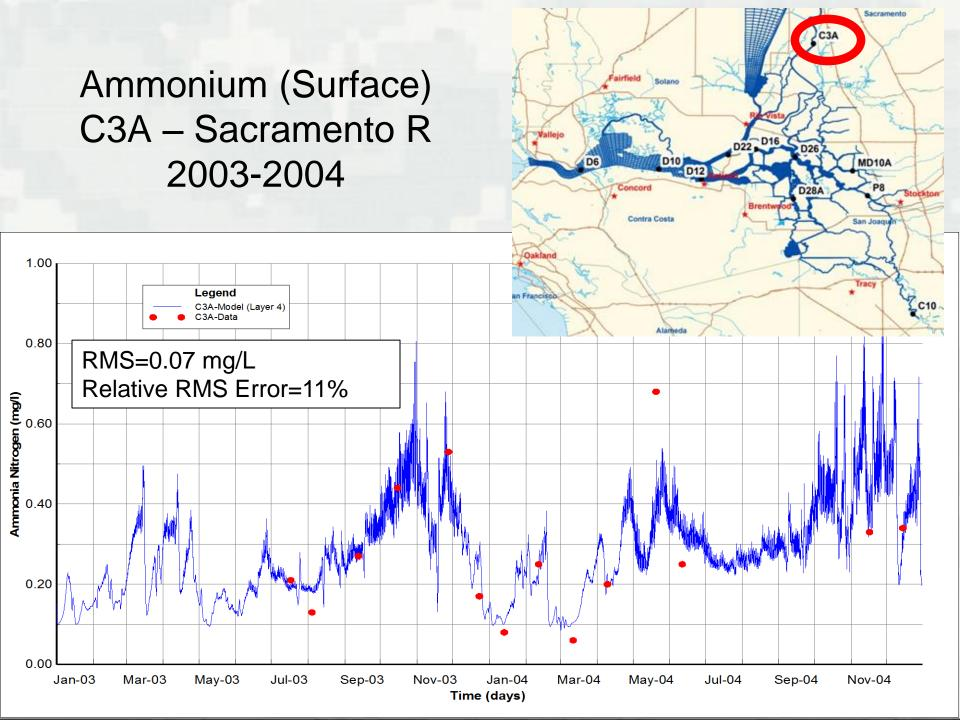
### Wind Effects: Suisun Bay

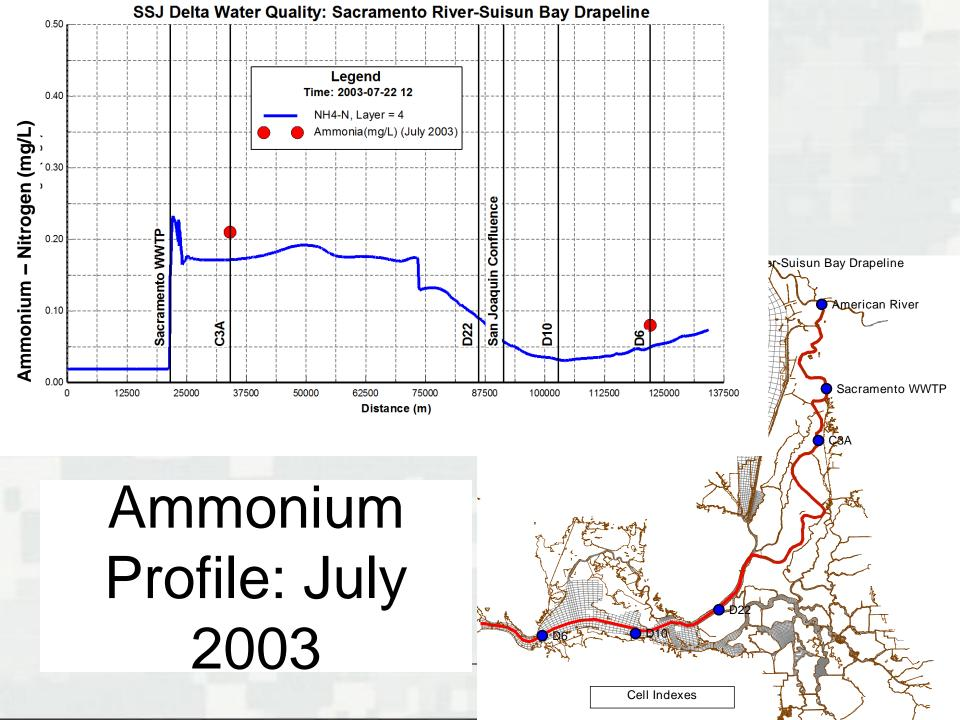




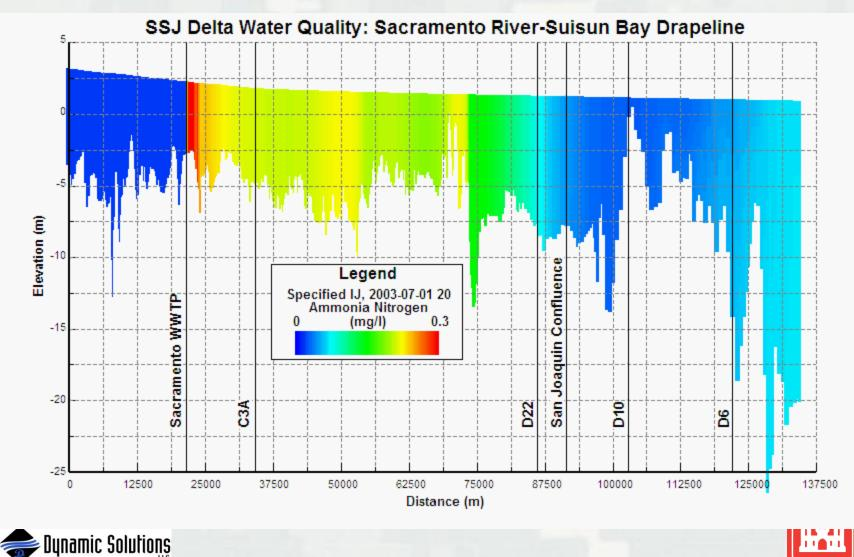
## **Dissolved Oxygen**







### Ammonia Profile: Sacramento River



BUILDING STRONG®

# Findings

- Bay-Delta hydrodynamic model- good agreement with water level, salinity & water temperature
- Delta WQ model- TSS and most WQ variables show reasonable agreement with observed data
- Delta WQ model reasonably depicts key large scale water quality transport & processes
- Delta hydrodynamic/WQ model linked to lower trophic level model (CASM) to describe interaction of flow, transport, salinity & WQ on food web resources





# Summary

- Model framework provides US Army Corps of Engineers, other State/Federal/local agencies and Stakeholders with advanced modeling tool for resource planning & restoration evaluations
- Public investment by USACE in the Bay-Delta & Delta EFDC models can be leveraged to support State/Federal/Local regulatory, policy and ecological restoration efforts





### Discussion

#### **Contact Information:**

Dynamic Solutions Andrew Stoddard astoddard@dsllc.com (540) 338-3642

USACE – Sacramento District Gene Maak Eugene.C.Maak@usace.army.mil (916) 557-7020



US Army Corps of Engineers BUILDING STRONG<sub>®</sub>